

Figure 1: Pipe North interpretation. Location of section line shown in Figure 2

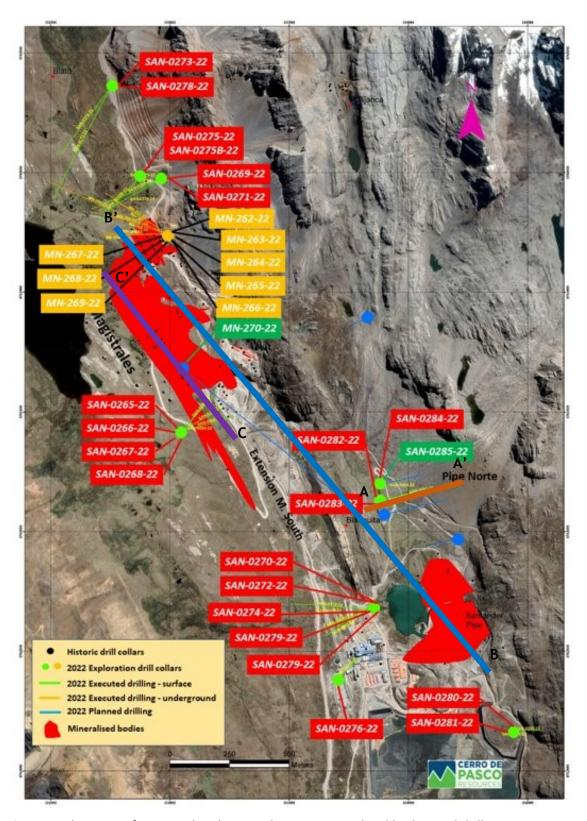


Figure 2: Plan view of Magistral and Santander Pipe mineralized bodies and drilling program executed to date

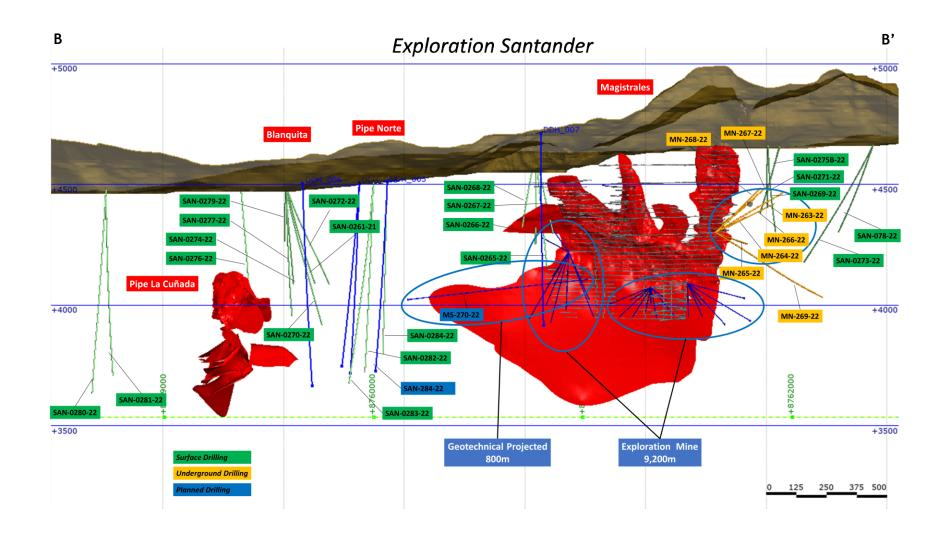


Figure 3: Cross-section showing executed and proposed surface and underground exploration boreholes

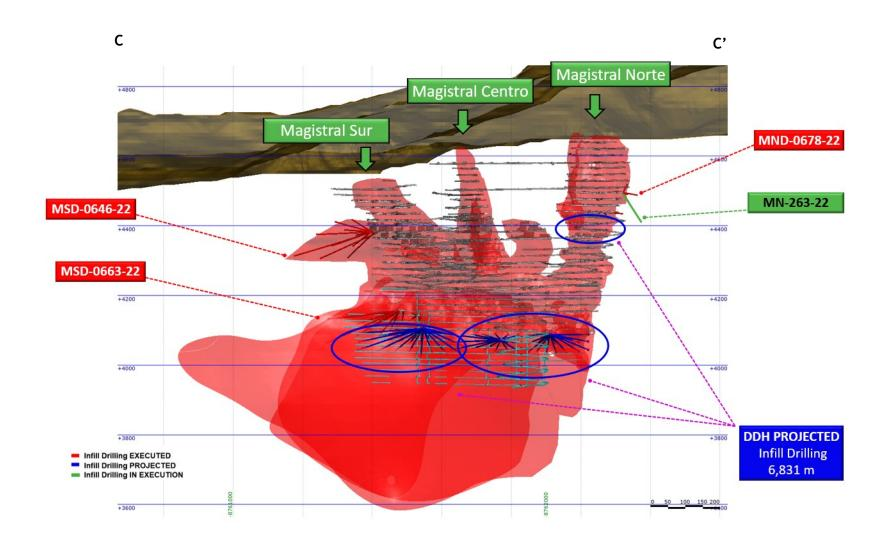


Figure 4: Infill drill program with drilled and programed holes